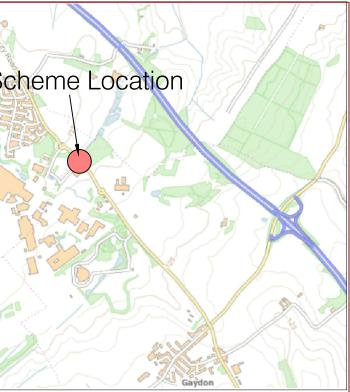
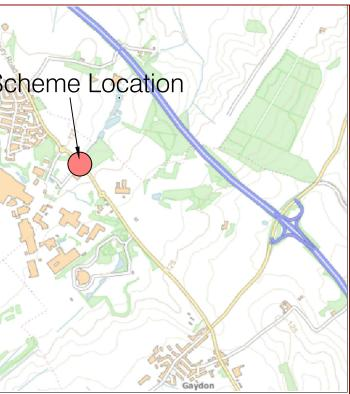
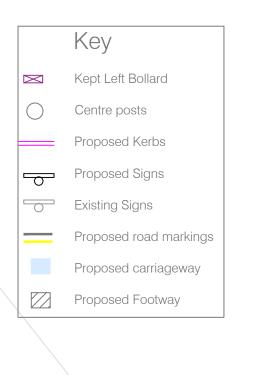
		sting No Right Turn sign to be removed d new sign with yellow backing board be installed.	Scheme Location
			Contraction of the second seco
			Key Proposed Kerbs Proposed Signs Signs Proposed road markings Proposed carriageway Proposed Footway
New steel Entrance Gates with a height restrict facility at 2m high	RY C	LOOK ROHT -	
Warwickshire County Council TRANSPORT Shire Hall Post Room Shire Kall Post Room Vww.warwickshire.gov.uk mailto:communities@warwickshire.gov.uk	NOTES H:\Traffic\AA_PROJECT SUPPORT\Lighthorne\No Right Turn TRO Avon Valley Bowls Club\1 drawings\1935-P-07C_08B_09A Pro Based on Ordnance Survey mapping with the permission of the Controller of HMSO © Crown Copyright and database right 2011. Ordnance Survey 100019520. All rights reserved. Unauthorised reproduction infringes copyright and may lead to prosecution or civil proceedings. Warwickshire County Council.	REV DATE BY CHK AMENDMENT 1 09/05/18 HK GP Sign and markings amendments 2 10/05/18 HK GP Centre bollards removal apposed Site Flan.7dwg // - - - - // - - - - // - - - - // - - -	Drawing title Drawn by HK Checked by GP Proposed No Right Turn TRO Avon Valley Bowls Club New Access B4100 Wade Lane Drawn by HK Checked by GP Project title Date Scale Project title NTS @ A3_L Project title Drawn Sclub Access Avon Valley Bowls Club Access TR10680



				Exist	ing No Righ	t Turn sign	to be properly on.		2 lest
				secu	ired in an up	oright positio	n.		25/1
、 、					5) /			S
		۱	//					Lighthorne	
									2A
					3			1	E C
				× ×					5
							Ň		EN .
			. ^						×77
			Y						Se f
								No.	8
								A TRA	
		F							
				•					
					°				
			1 A		٥				
	0					0			
V X	*				Ŷ				
XX		2				0	\wedge		
				$\angle 7 \rangle$			0		
		Z	2 7						
		7	30 .						
							N	, o	
			þ						
New steel Entrance G	ates with a height restrie	ction						Ň	
facility at 2m high				~~~~~~~~~~~~~~~~~~~~~~~~~~~~~~~~~~~~~~~					
×									
12		NOTES			REV		СНК	AMENDMENT	Drawir
Warwickshire County Council	Traffic & Road Safety Communities, Shire Hall Post Room Warwick, CV34 4SP				-	//	-	-	Pro
TRANSPORT AND ECONOMY	Warwick, CV34 4SP Tel : 01926 410410	H:\Traffic\AA_PROJECT SUPPORT\Lighthorne' Based on Ordnance Survey mapping with the permissic	on of the Controller of HMSO	1 drawings\1935-P-07C_08B_09A Propo	osed Site Plan.dwg		-	-	
www.warwickshire.gov.uk mailto:communities@warwickshire.gov.uk		© Crown Copyright and database right 2011. Ordin All rights reserved. Unauthorised reproduction infringes copyright and may Warwickshire County Council.	ance Survey 100019520		-	//	-	-	Projec Av
manto.communities@warwickShire.gov.uk		warwickshire County Council.					1 1		

_ I	All rights reserved.
	Unauthorised reproduction infringes copyright and may lead to prosecution or civil proceedings.
	Warwickshire County Council.





	Drawing title	Drawn by	Checked by		
	Proposed No Pight Turn TPO	HK	GP		
	Proposed No Right Turn TRO	Date			
	Avon Valley Bowls Club	Feb 2018			
	New Access	Scale			
	B4100 Wade Lane	NTS @ A3_L			
	Project title	Drawing num	ber		
	Avon Valley Bowls Club Access	TR10680			

Avon Valley Bowls Club, New Access, B4100 Wade Lane, Lighthorne

Prohibition of Right Turn movement

1. STATEMENT OF REASONS

- **1.1** Warwickshire County Council in exercise of their powers under the Traffic Regulation Act 1984, propose to introduce a permanent Traffic Regulation Order, the effect of which will be to prohibit vehicles travelling southbound on B4100 Wade Lane from turning right into Avon Valley Bowls Club and prohibit also to vehicles exiting the Avon Valley Bowls Club from turning right onto the B4100 Wade Lane.
- **1.2** The proposed new access along the B4100 Wade Lane, Lighthorne approved by Warwickshire County Council will be used for Avon Valley Bowls Club. Presently, a temporary access is provided for the Severn Trent works, which is proposed to convert into a priority junction to provide an access to Avon Valley Bowls Club.
- **1.3** A detailed transport assessment has been undertaken and, in the interests of highway safety, the access junction to Avon Valley Bowls Club will operate only as a left turn in from Wade Lane and a left turn out onto Wade Lane.

2. SCHEDULE

- **2.1** For clarity and avoidance of confusion, it should be read in conjunction with Plan No. TR10680 (Rev 2) Proposed No Right Turn TRO.
- **2.2** List of the prohibition of Right turns:
 - Vehicles exiting the Avon Valley Bowls Club from turning right onto B4100 Wade Lane.
 - The southbound vehicles on B4100 Wade Lane from turning right into the Avon Valley Bowls Club.

3. EXISTING ORDERS TO BE AMENDED

None